

May 2, 2018

City of Mercer Island 9611 SE 36th Street Mercer Island, WA 98040

Attn: Robin Proebsting, Senior Planner

Subject: Edward Mills Property – 5236 W Mercer Way Wetland Delineation Professional Opinion Concurrency Letter

Dear Mr. Proebsting:

This professional opinion concurrence letter provides a brief summary of our review of the wetland delineation and rating conducted by Red Wing Environmental at 5200 Block West Mercer Way, Mercer Island, Washington 98040 (Tax Parcel Number 192405-9324). PACE's scope includes preparing a professional opinion concurrence letter based on findings from an on-site review of the wetland delineation, conducting an independent review of the wetland rating using the Washington Department of Ecology 2014 rating system, commenting on any differences found in the delineation, data or rating, and commenting on the proposed buffer averaging and mitigation plan.

Site Review of Wetland Delineation

PACE staff visited the site on March 12, 2018. The purpose of the site visit was to observe the site conditions on the property and review the wetland delineation and rating performed by Mark Rigos, P.E. and Chris Holcomb, Wetland Specialist.

Wetlands

PACE staff surveyed the project site to verify the location of the stream and associated slope wetland as delineated by Mark Rigos and Chris Holcomb (Red Wing Environmental) in 2017. Site conditions were assessed based on the methodology in the Western Mountains, Valleys, and Coasts Regional Supplement to the Corps of Engineers 1987 Wetlands Delineation Manual. The methodology outlined in the manual is based upon three essential characteristics of wetlands: (1) hydrophytic vegetation; (2) hydric soils; and (3) wetland hydrology. Field indicators of these three characteristics must all be present in order to determine that an area is a wetland (unless problem areas or atypical situations are encountered). Once the field survey was completed and field data collected, a review of the Critical Areas Study for the Edward Mills Property was done to compare data. With very minor exception, the wetland was located as mapped in 2017. The soils and vegetation were as stated on the data forms and the wetland rating form was reviewed and found to accurately classify the wetland as a Category IV wetland. A drawing showing the location of sample points and the wetland boundary is provided.

Finding: PACE concurs with the wetland delineation performed on the subject parcel in 2017.

Wetland Rating

PACE reviewed the Wetland Rating Form – Western Washington Updated Oct 2008 prepared by Red Wing Environmental. PACE's review did not result in a different rating.

Finding: PACE concurs that the wetland is a Category IV wetland.

May 1, 2018 Robin Proebsting City of Mercer Island Page 2 of 4

Watercourse

Based on the March 2018 site visit, the Type 3 stream running east to west at the south property line is also accurately classified, located and described as having a down gradient of about 30 percent and being about 18 inches wide and 4 inches deep. The riparian vegetation consists mostly of Himalayan blackberry (*Rubus bifrons*) and English ivy (*Hedera helix*) with some sword fern and salmonberry. The overhead canopy is mostly red alders (*Alnus rubra*) from upslope with some Indian plum (*Oemleria cerasiformis*).

Finding: PACE concurs that the stream on site is a NF – Non-fish bearing Type 3 water course.

Mitigation Plan

Because of the physical limitations of the site the proposed project will encroach into the 25-foot reduced wetland buffer. The wetland reports point out that *"Buffers can be altered to accommodate development by either buffer reduction or through a buffer averaging approach."* The Red Wing Report does not go into detail on the reduction and buffer averaging. The mitigation details are found on the Mitigation Plan Sheet W.1.0 which details the planting and shows an additional buffer area in the southeast corner of the property which extends 20-feet outside of the required 35-foot buffer. The mitigation calls for the removal of noxious and invasive species including Himalayan blackberry (*Rubus bifrons*) and English ivy (*Hedera helix*) and subsequent plantings along with a 5-year monitoring plan for the plant installations.

Finding: PACE recommends that the Mitigation Plan be revised to address the following:

- The mitigation plan should be updated to include labels to better locate the wetland and the wetland buffer.
- The noxious and invasive weed removal areas should include both the entire wetland and buffer areas, to improve the chances of controlling these aggressive invasive non-native plants.
- The mitigation plan should include a table of figures to quantify the areas of buffer impact and the areas proposed for mitigation to provide analysis of no net loss.
- Removal instructions should say, "Where encountered, invasive weed species should be removed manually, from the wetland and buffer areas, without the use of herbicides except in rare cases when applied by a state licensed herbicide applicator."
- The mitigation plan should include a table of figures to quantify the areas of impact and the areas proposed for mitigation to provide analysis of no net loss.
- The number of plant stock materials should be revised to reflect the additional mitigation areas.
- We don't recommend planting highly aggressive natives such as soft rush (*Juncus effusus*) because they tend to form monocultures. If site conditions suit them, they will probably move in anyway.
- We recommend cutting back on the manna grass (*Glyceria grandis*) which can be aggressive and better suited in wet meadows. We recommend replacing or mixing with slough sedge (*Carex obnupta*) which is good for steep wet slopes and small-fruited bulrush (*Scirpus microcarpus*).
- Existing trees should be better shown to help show where new plantings are proposed and to show that crowding won't be a problem



May 1, 2018 Robin Proebsting City of Mercer Island Page 3 of 4

- Recommend cutting back on Red Cedar and adding Sitka spruce (Picea sitchensis) and Western hemlock (*Tsuga heterophylla*) into the mix for trees.
- Recommend adding the following to the shrub mixture; Indian plum (*Oemleria cerasiformis*), Bald-hip rose (*Rosa gymnocarpa*), Sitka willow (*Salix sitchensis*), and Black twinberry (*Lonicera involucrata*).
- The Critical Areas sign on the plan is for King County.
- On Sheet W1.0, the note stating, "*Area is well vegetated*", the existing vegetation is not shown or identified.
- On Sheet W1.0, the note stating, "*End new split rail fence at south prop. Line*", appears to point to the orange checkered NDPE fence.
- The Legend lists temporary shoring, which is not visible on the plan, wetland flags, which are also not visible on the plan, and sample point Flag #s, also not visible on the plan. Recommend that these items be removed from the legend or made visible on the plan sheet.

Eagle Nests

The area was also surveyed for eagle's nests. The City of Mercer Island has 13 nests mapped on the island. However, while there are trees on and near the site that could be used as perch trees, no nests were observed within 1,000 feet of the project property and the nearest mapped nest is at least 1,600 feet to the northeast of the project site.

Finding: No eagles nests found within 1,000 feet of property.

Conclusion

It is staff's professional opinion, that the wetland has been delineated and the Category rated correctly. The stream is a NF (Type 3). There are no eagle nests within 1,000 feet of the property. Finally, with the recommend revisions the wetland buffer mitigation plan and proposed buffer averaging plan appear to meet the City of Mercer Island requirements. PACE agrees with the overall mitigation proposed based on our recommendation.

If you have any question or concerns, please contact Eilean Davis, at 425.827.2014 or <u>eileand@paceengrs.com</u>.

Respectfully,

PACE Engineers, Inc.

Robert Knable PWS, Sr. Wetland Scientist



CC:



www.paceengrs.com

May 1, 2018 Robin Proebsting City of Mercer Island Page 4 of 4

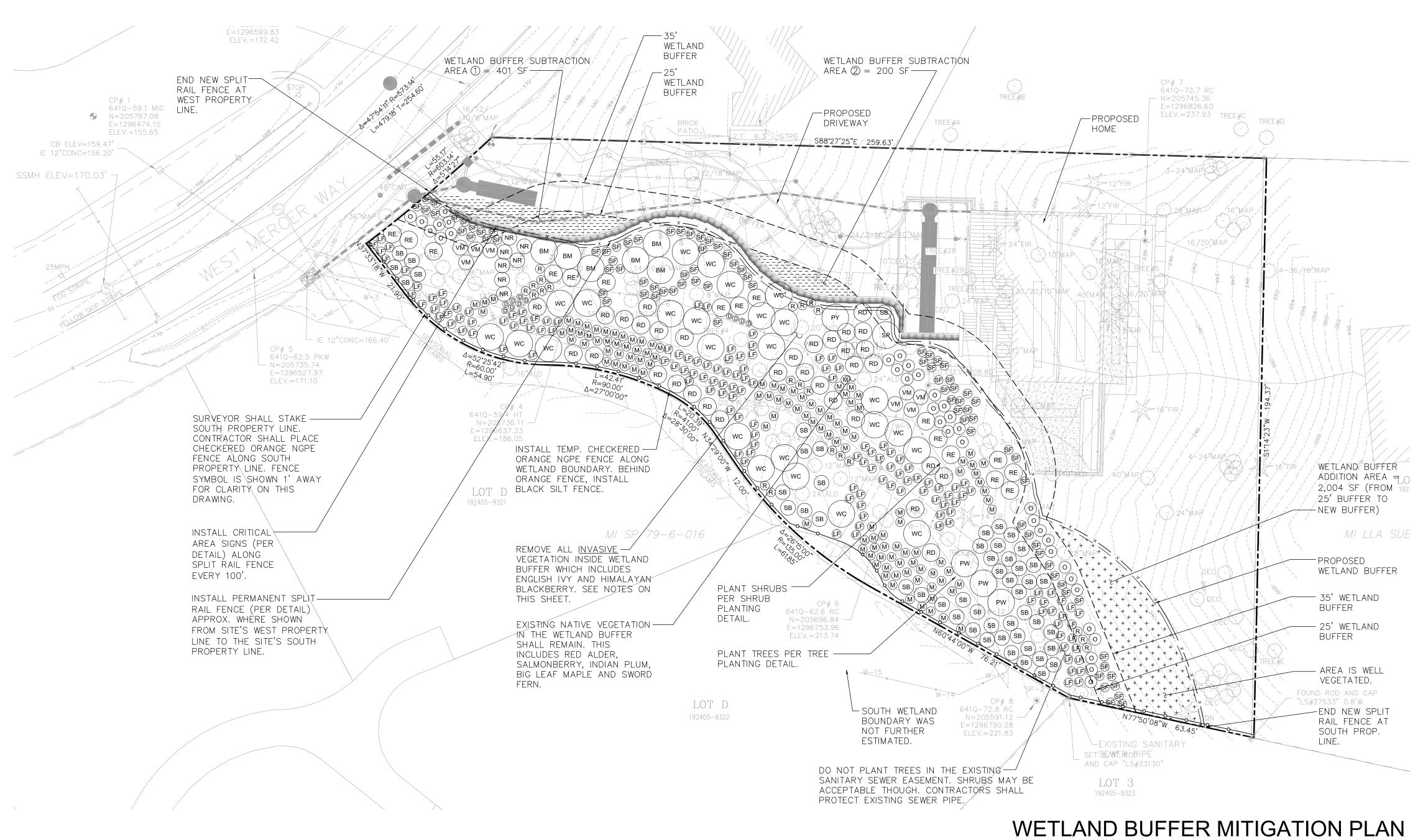
Attachments:

1. Wetland Buffer Mitigation Plan, dated 4/16/2018, produced by Mark Rigos, 440 SE Darst Street, Issaquah, WA 98027, 425.652.6013



MILLS SINGLE FAMILY RESIDENTIAL (SFR)

	PLANT MATERIALS FOR WETLAND BUFFER RESTORATION									
SYMBOL	COMMON NAME	SCIENTIFIC NAME	<u>SIZE</u> <u>TOTA</u>	_ NUMBER	<u>STRATUM</u>	SPACING ON <u>CENTER</u>	MAX <u>HEIGHT</u>	SITE PLACEMENT	LIGHT NEEDS	
BM	BIG LEAF MAPLE	ACER MACROPHYLLUM	2 GAL.	6	TREE	9'	100'	DRIER BUFFER	SHADE TOLERANT	
SP	SHORE PINE	PINUS CONTORTA	2 GAL.	1	TREE	9'	60'	WETTER BUFFER	HIGHLY ADAPTABLE	
PY	PACIFIC YEW	TAXUS BREVIFOLIA	2 GAL.	1	TREE	9'	80'	WETTER BUFFER	SHADE TOLERANT	
wc	WESTERN RED CEDAR	THUJA PLICATA	2 GAL.	25	TREE	9'	230'	SATURATED SOILS	SHADE DEPENDENT	
PW	PACIFIC WILLOW	SALIX LASIANDRA	2 GAL.	3	TREE	9'	50'	SATURATED SOILS	HIGHLY ADAPTABLE	
RD	RED-OSIER DOGWOOD	CORNUS STOLONIFERA	2 GAL.	33	SHRUB	6'	20'	SATURATED SOILS	SHADE TOLERANT	
VM	VINE MAPLE	ACER CIRCINATUM	2 GAL.	8	SHRUB	5'	25'	WETTER BUFFER	SHADE DEPENDENT	
SB	SALMONBERRY	RUBUS SPECTABILIS	2 GAL.	51	SHRUB	5'	15'	WETTER BUFFER	HIGHLY ADAPTABLE	
RE	RED ELDERBERRY	SAMBUCUS RACEMOSA	2 GAL.	16	SHRUB	6'	20'	WETTER BUFFER	HIGHLY ADAPTABLE	
NR	NOOTKA ROSE	ROSA NUTKANA	2 GAL.	7	SHRUB	5'	10'	WETTER BUFFER	SHADE TOLERANT	
0	SHORT OREGON GRAPE	BERBERIES NERVOSA	2 GAL.	35	SHRUB	4'	4'	DRIER BUFFER	SHADE TOLERANT	
SF	WESTERN SWORD FERN	POLYSTICHUM MUNITUM	2 GAL.	89	FERN	3'	5'	DRIER BUFFER	SHADE TOLERANT	
R	SOFT RUSH	JUNCUS EFFUSES	1 GAL.	22	RUSH	3'	3'	SATURATED SOILS	SHADE TOLERANT	
LF M	LADY FERN	ATHYRIUM FILIX-FEMINA	1 GAL.	142	FERN	3'	4'	WETTER BUFFER	SHADE TOLERANT	
M	TALL MANNAGRASS	GLYCERIA ELATA	1 GAL.	105	GRASS	3'	4.5'	WATER'S EDGE	SHADE DEPENDENT	
D	DEER FERN	BLECHUM SPICANT	1 GAL.	11	FERN	2'	2'	WETTER BUFFER	SHADE DEPENDENT	



PROJECT INFORMATION

PROJECT NAME:

MILLS SINGLE FAMILY RESIDENCE

TAX PARCEL NUMBER: 192405-9324

SITE ADDRESS: 5236 WEST MERCER WAY

MERCER ISLAND, WA 98040

15,682 SQUARE FEET / 0.36 ACRES

JURISDICTION: CITY OF MERCER ISLAND

AREA CALCULATIONS:

ONSITE WETLAND AREA = 6,806 SF ONSITE 35-FOOT WETLAND BUFFER AREA = 11,315 SF ONSITE 25-FOOT WETLAND BUFFER AREA = 7,911 SF PROPOSED BUFFER ADDITION = 2,004 SF PROPOSED BUFFER SUBTRACTION = 601 SF

BUFFER ADDITION > SUBTRACTION

PURPOSE OF MITIGATION IS TO IMPROVE FUNCTIONS AND VALUES OF WETLAND AND WETLAND BUFFER.

PROPERTY OWNER: ED MILLS 8430 53RD PL MERCER ISLAND

APPLICANT: JOSEPH GREIF 921 NE BOAT STREET SEATTLE, WA 98105 (206) 465-4201

CIVIL ENGINEER:

PACE ENGINEERS DAN WESTLEY, P.E. 11255 KIRKLAND WAY, SUITE 300 KIRKLAND, WA 98033 (425) 827-2014

ARCHITECT: GREIF ARCHITECTS JOSEPH GREIF

921 NE BOAT STREET SEATTLE, WA 98105 (206) 465-4201 GREIF@MSN.COM

SURVEYOR:

PACE ENGINEERS, INC. 11255 KIRKLAND WAY, SUITE 300 KIRKLAND, WA 98033 (425) 827-2014

WETLAND BIOLOGISTS:

MARK RIGOS, P.E. AND CHRIS HOLCOMB 440 SE DARST STREET ISSAQUAH, WA 98027

(425) 652-6013 MARKRIGOS@HOTMAIL.COM SHEET INDEX: W1.0 WETLAND BUFFER MITIGATION PLAN W2.0 MITIGATION NOTES AND DETAILS

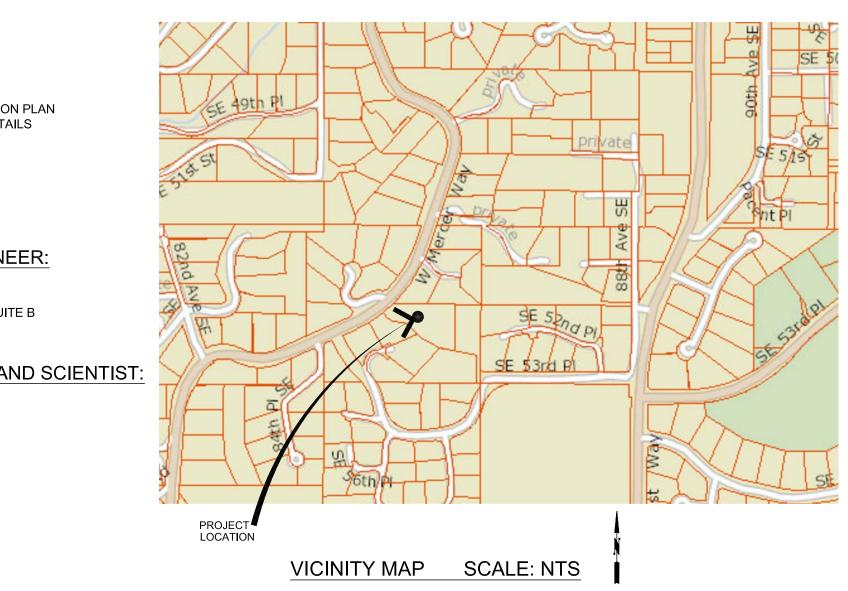
ARBORIST: ARBOR OPTIONS, LLC RYAN RINGE (206) 755-5826

RYAN@ARBOROPTIONS.COM <u>GEOTECHNICAL ENGINEER:</u> PAN CEO, INC.

JON REHKOFF, P.E. 3213 EASTLAKE AVENUE EAST, SUITE B SEATTLE, WA 98102 (206) 262-0370

PROFESSIONAL WETLAND SCIENTIST PACE ENGINEERS, INC.

ROBERT KNABLE 11255 KIRKLAND WAY, SUITE 300 KIRKLAND, WA 98033 (425) 827-2014



SPECIAL NOTES:

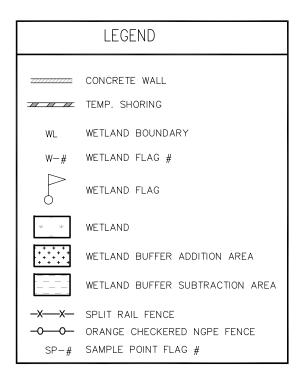
1. TREE DATA FOR EXISTING TREES IS SHOWN ON THE TOPOGRAPHICAL AND BOUNDARY SURVEY PROVIDED BY OTHERS.

INVASIVE REMOVAL NOTES:

BEFORE INSTALLING PLANTINGS FOR RESTORATION AREAS, TAKE NOTE OF ANY INVASIVE WEED SPECIES FOUND ON-SITE. CONTROL OF THESE SPECIES IS VERY IMPORTANT IN RESTORATION AREAS IN ORDER TO ALLOW FOR THE SUCCESSFUL ESTABLISHMENT OF PLANTINGS THAT MIGHT OTHERWISE HAVE DIFFICULTY COMPETING WITH THESE AGGRESSIVE PLANTS.

WHERE ENCOUNTERED, INVASIVE WEEDS SHOULD BE REMOVED MANUALLY WITHOUT THE USE OF PESTICIDE (INCLUDES HERBICIDE), EXCEPT IN RARE CASES WHEN APPLIED BY A STATE LICENSED PESTICIDE APPLICATOR. MANUAL REMOVAL CAN BE ACCOMPLISHED BY GRUBBING OUT PLANTS AND ROOTS ENTIRELY (INCLUDING SEED PODS, FRUITS AND LEAVES) WITHOUT SIMULTANEOUSLY SPREADING MORE SEEDS. THE IDEAL TIME FOR REMOVAL IS PRIOR TO FLOWERING IN SPRING OR SUMMER. IF REMOVAL IS TO OCCUR AFTER FLOWERING, IT IS RECOMMENDED THAT FLOWERS BE CUT OFF AND DISPOSED OF PRIOR TO GRUBBING. GRUBBED OUT MATERIALS SHOULD BE DISPOSED OF OFF-SITE IMMEDIATELY, SINCE MANY OF THESE SPECIES ARE STILL CAPABLE OF PROPAGATING POST-REMOVAL. DO NOT USE WEED MATERIALS FOR MULCH AND DO NOT PUT INTO COMPOST OR YARD WASTE BINS.

ONCE THE INVASIVE SPECIES HAVE BEEN REMOVED, YOU CAN ASSESS SITE SOIL QUALITY. CERTAIN INVASIVE SPECIES SUCH AS SCOTCH BROOM DISPERSES THOUSANDS OF SEEDS PER PLANT. IN EXTREME CASES, TOPSOIL REMOVAL MAY BE NECESSARY TO EVACUATE THE INVASIVE SEED BANK. DENSE NATIVE PLANTING IS RECOMMENDED AND HAS PROVEN SUCCESSFUL AT PREVENTING WEEDY AND/OR INVASIVE SPECIES FROM REEMERGING.





11 \square TR 98(13 О 80 A RIG 65 ARK UA 25) \square Q 4 4 S 4 Σ 0 S 140 IS

MILLS SFR 5236 WEST MERCER WAY MERCER ISLAND, WA 98040

REV.

DATE:





2. VEGETATION WILL HAVE 100% SURVIVAL RATE AFTER YEAR 1 AND 85% AFTER YEAR 2. VEGETATION WILL HAVE AN 80% SURVIVAL RATE THROUGH THE MONITORING PERIOD. THERE WILL BE LESS THAN 10% AERIAL COVER BY NON-NATIVE INVASIVE SPECIES IN THE MITIGATION AREA DURING THE ENTIRE MONITORING PERIOD 3. SHRUB COVER WILL BE GREATER THAN 60% AFTER YEAR 1, AND GREATER THAN 60% AFTER YEAR 2, AND GREATER THAN 85% AFTER YEAR 5.

THE GOAL OF THIS MITIGATION PLAN IS TO PROVIDE EQUIVALENT OR GREATER HABITAT ASSOCIATED WITH STREAM AND WETLAND BUFFER RESTORATION. IT

4. NON-NATIVE INVASIVE PLANTS WILL NOT MAKE UP MORE THAN 10% OF COVER IN ANY GROWING SEASON

5. IF ANY MONITORING REPORT OR CITY INSPECTION SHOWS THAT MITIGATION IS NOT MEETING THESE PERFORMANCE STANDARDS, BOND HOLDER WILL WORK WITH CITY TO PERFORM CORRECTIVE ACTIONS APPROPRIATE TO THE MITIGATION: E.G., FAILING PLANTS WILL BE REPLACED, OTHER PLANT SPECIES WILL BE SUBSTITUTED, NON-NATIVE INVASIVE WILL BE REMOVED BY HAND WITHOUT PESTICIDES. ETC.

6. WHEN IT IS AVAILABLE, CONTACT INFORMATION MUST BE PROVIDED TO CITY FROM THE APPLICANT THAT INCLUDES NAMES, ADDRESSES, AND PHONE NUMBERS OF PERSONS/FIRMS THAT WILL BE RESPONSIBLE FOR INSTALLING REQUIRED PLANTING, AND PERFORMING REQUIRED MAINTENANCE AND MONITORING.

7. FOR THE FIRST YEAR FOLLOWING INSTALLATION, WATER THE MITIGATION AREA AT A RATE OF ONE INCH PER WEEK FROM JUNE THROUGH OCTOBER, IN WEEKS WHEN THERE IS LESS THAN ONE INCH OF RAINFALL. ALSO, THE MITIGATION AREA SHALL BE WATERED AS APPROPRIATE DURING THE VARIOUS SEASONS COMPOSED OF WEIGHT PERCENTAGES SPECIFIED IN THE TABLE. ALL SEED MATERIALS SHALL BE FREE OF WEED SEEDS OR OTHER FOREIGN TO ENSURE A HIGH SHRUB SURVIVAL RATE.

8. IMPLEMENTATION OF THE MITIGATION PLAN MUST OCCUR DURING THE FIRST DORMANT SEASON FOLLOWING INSTALLATION. INSTALLATION MUST BE INSPECTED AND APPROVED BY CITY. THE INSTALLATION INSPECTION WILL VERIFY THAT SOILS HAVE BEEN DECONSOLIDATED AND AMENDED, PLANTS ARE INSTALLED ACCORDING TO DESIGN AND IN GOOD HEALTH, AREA HAS BEEN SEEDED, AND OTHER CONDITIONS HAVE BEEN MET. NURSERY INVOICES MUST BE PROVIDED TO INSPECTOR ONCE APPROVED MONITORING PERIOD BEGINS

9. MONITORING PERIOD WILL BE FOR FIVE YEARS, WITH RESULTS OF ANNUAL MONITORING EVENTS REPORTED TO THE CITY. MONITORING MAY BE EXTENDED IF FINAL INSPECTION SHOWS RESTORATION HAS NOT ACHIEVED PERFORMANCE STANDARDS, UNTIL SUCH TIME AS PERFORMANCE STANDARDS HAVE BEEN MET.

10. MONITORING MUST INCLUDE DESCRIPTION/DATA FOR: -PLANT SURVIVAL, VIGOR, AND ESTIMATED ÁERIAL COVERAGE

GENERAL NOTES:

IS A 5-YEAR MONITORING PERIOD.

-OBSERVED WILDLIFE, INCLUDING AMPHIBIANS, AVIANS, AND OTHERS -RECEIPTS FOR OFFSITE DISPOSAL OF ANY DUMPING, WEEDS, OR INVASIVE PLANTS

-4"x6" COLOR PHOTOGRAPHS FROM PERMANENT PHOTO-POINTS AS SHOWN ON REVISED MITIGATION PLANS

11. THE MITIGATION AREA/BUFFER MUST BE IDENTIFIED USING PERMANENT SENSITIVE AREA BOUNDARY SIGNS INSTALLED IN TWO LOCATIONS. SIGNS ARE AVAILABLE FOR SALE AT THE KING COUNTY DPER CASHIER.

12. ANY DEFICIENCY DISCOVERED DURING ANY MONITORING OR INSPECTION VISIT MUST BE CORRECTED WITHIN 60 DAY

13. PRIOR TO BEGINNING ANY WORK, THE APPLICANT MUST PROVIDE A RESTORATION BOND OR ASSIGNMENT OF FUNDS PER CITY PROCEDURES. A BOND QUANTITY WORKSHEET WILL NEED TO BE COMPLETED BASED ON ALL ELEMENTS OF THE MITIGATION PLAN. THE TOTAL COST, PLUS CONTINGENCY FEES, WILL BE THE AMOUNT OF THE RESTORATION BOND THE APPLICANT IS REQUIRED TO PROVIDE. NOTE THAT THE APPROVED BOND WILL INCLUDE REQUIRED START DATE

FOR MITIGATION CONSTRUCTION. BONDS ARE ELIGIBLE FOR REDUCTION TO MAINTENANCE STATUS AFTER SUCCESSFUL INSTALLATION INSPECTION, PROVIDING THAT IT ALSO MEETS PERFORMANCE STANDARDS ESTABLISHED IN THE MITIGATION PLAN AND CITY SENSITIVE AREA MITIGATION GUIDELINES (OCTOBER 2000). 14. STANDARDS: ALL WORK AND MATERIALS SHALL CONFORM TO CITY STANDARDS AND SPECIFICATIONS, AND TO THE SPECIFICATIONS AND DETAILS SHOWN ON

THESE PLANS.

15. CONTRACTOR'S QUALIFICATIONS: ALL WORK SHALL BE PERFORMED BY A LICENSED LANDSCAPE CONTRACTOR REGISTERED IN THE STATE OF WASHINGTON CONTRACTOR MUST BE EXPERIENCED IN MITIGATION AND RESTORATION WORK. THE CONTRACTOR SHALL PROVIDE THAT THERE IS ONE PERSON ON THE SITE AT ALL TIMES DURING WORK AND INSTALLATION WHO IS THOROUGHLY FAMILIAR WITH THE TYPE OF MATERIALS BEING INSTALLED AND THE BEST METHODS FOR THEIR INSTALLATION, AND WHO SHALL DIRECT ALL WORK BEING PERFORMED UNDER THESE SPECIFICATIONS. THIS PERSON SHALL HAVE A MINIMUM OF FIVE (5) YEARS EXPERIENCE INSTALLING NATIVE PLANT MATERIALS FOR WETLAND MITIGATION OR RESTORATION PROJECTS, UNLESS OTHERWISE ALLOWED BY THE

LANDSCAPE DESIGNER, WETLAND BIOLOGIST AND/OR CITY ECOLOGIST. 16. SITE CONDITIONS: THE APPLICANT SHALL IMMEDIATELY NOTIFY CITY OF ANY DISCREPANCIES BETWEEN THESE PLANS AND THE SITE CONDITIONS. THE LOCATIONS OF PLANTS AND THE QUANTITIES OF PLANTS SHOWN MAY BE MODIFIED IN THE FIELD BY THE LANDSCAPE DESIGNER AND / OR THE WETLAND

BIOLOGIST BASED ON FIELD CONDITIONS AT THE TIME OF PLANTING.

17. PLANTS: PLANTS IN NUMBER AND SIZE ARE REQUIRED IN ACCORDANCE WITH APPROVED PLANS.

A. ORIGIN: PLANT MATERIALS SHALL BE NATIVE PLANTS, NURSERY GROWN IN THE PUGET SOUND AREA OF WASHINGTON. DUG PLANTS MAY ONLY BE USED UPON APPROVAL OF THE CITY.

B. HANDLING: PLANTS SHALL BE HANDLED SO AS TO AVOID ALL DAMAGE, INCLUDING BREAKING, BRUISING, ROOT DAMAGE, SUNBURN, DRYING, FREEZING OR OTHER INJURY. PLANTS MUST BE COVERED DURING TRANSPORT. PLANTS SHALL NOT BE BOUND WITH WIRE OR ROPE IN A MANNER THAT COULD DAMAGE BRANCHES. PROTECT PLANT ROOTS WITH SHADE AND WET SOIL IN THE TIME PERIOD BETWEEN DELIVERY AND INSTALLATION. DO NOT LIFT CONTAINER STOCK BY TRUNKS, STEMS, OR TOPS. DO NOT REMOVE FROM CONTAINERS UNTIL READY TO PLANT. WATER ALL PLANTS AS NECESSARY TO KEEP MOISTURE LEVELS APPROPRIATE TO THE SPECIES HORTICULTURAL REQUIREMENTS. PLANTS SHALL NOT BE ALLOWED TO DRY OUT. ALL PLANTS SHALL BE WATERED THOROUGHLY IMMEDIATELY UPON INSTALLATION. SOAK ALL CONTAINERIZED PLANTS THOROUGHLY PRIOR TO INSTALLATION. BARE ROOT PLANTS ARE SUBJECT TO THE FOLLOWING SPECIAL REQUIREMENTS, AND SHALL NOT BE USED UNLESS PLANTED BETWEEN NOVEMBER 1 AND MARCH 1, AND ONLY WITH THE PERMISSION OF THE LANDSCAPE DESIGNER AND CITY ECOLOGIST. BARE ROOT PLANTS MUST HAVE ENOUGH FIBROUS ROOT TO INSURE PLANT SURVIVAL. ROOTS MUST BE COVERED AT ALL TIMES WITH MUD AND/OR WET STRAW, MOSS, OR OTHER SUITABLE PACKING MATERIAL UNTIL TIME OF INSTALLATION. PLANTS WHOSE ROOTS HAVE DRIED OUT FROM EXPOSURE WILL NOT BE ACCEPTED AT INSTALLATION INSPECTION.

C. STORAGE: PLANTS STORED BY THE APPLICANT FOR LONGER THAN ONE MONTH PRIOR TO PLANTING SHALL BE PLANTED IN NURSERY ROWS, AND TREATED IN COMPLEXITY FROM A LIST OF PLANTS SUBSTITUTED, TO CROSS-SECTIONS OF PROPOSED ENGINEERED STRUCTURES. ONCE APPROVED, IT IN COMPLEXITY FROM A LIST OF PLANTS SUBSTITUTED, TO CROSS-SECTIONS OF PROPOSED ENGINEERED STRUCTURES. ONCE APPROVED, IT MAY BE INSTALLED, AND WILL REPLACE THE APPROVED MITIGATION PLAN. IF THE FAILURE IS SUBSTANTIAL, THE CITY MAY EXTEND THE IN A MANNER SUITABLE TO THAT SPECIES HORTICULTURAL REQUIREMENTS. PLANTS MUST BE REINSPECTED BY THE WETLAND BIOLOGIST AND / OR LANDSCAPE DESIGNER PRIOR TO INSTALLATION.

D. DAMAGED PLANTS: DAMAGED DRIED OUT, OR OTHERWISE MISHANDLED PLANTS WILL BE REJECTED AT INSTALLATION INSPECTION. ALL REJECTED PLANTS SHALL BE IMMEDIATELY REMOVED FROM THE SITE.

E. PLANT NAMES: PLANT NAMES SHALL COMPLY WITH THOSE GENERALLY ACCEPTED IN THE NATIVE PLANT NURSERY TRADE. ANY QUESTION REGARDING PLANT SPECIES OR VARIETY SHALL BE REFERRED TO THE LANDSCAPE DESIGNER, WETLAND BIOLOGIST OR CITY ECOLOGIST. ALL PLANT MATERIALS SHALL BE TRUE TO SPECIES AND VARIETY AND LEGIBLY TAGGED.

F. PLANT SUBSTITUTIONS: PLANT SUBSTITUTIONS ARE NOT PERMITTED WITHOUT THE PERMISSION OF THE LANDSCAPE DESIGNER, WETLAND BIOLOGIST AND/OR CITY ECOLOGIST. SAME SPECIES SUBSTITUTIONS OF LARGER SIZE DO NOT REQUIRE SPECIAL PERMISSION. G. QUALITY AND CONDITION: PLANTS SHALL BE NORMAL IN PATTERN OF GROWTH, HEALTHY, WELL-BRANCHED, VIGOROUS, WITH WELL-DEVELOPED ROOT

SYSTEMS, AND FREE OF PESTS AND DISEASES. DAMAGED, DISEASED, PEST-INFESTED, SCRAPED, BRUISED, DRIED OUT, BURNED, BROKEN, OR DEFECTIVE PLANTS WILL BE REJECTED. PLANTS WITH PRUNING WOUNDS OVER 1" IN DIAMETER WILL BE REJECTED.

H. ROOTS. ALL PLANTS SHALL BE BALLED AND BURLAPPED OR CONTAINERIZED, UNLESS EXPLICITLY AUTHORIZED BY THE LANDSCAPE DESIGNER. ROOT BOUND PLANTS OR B&B PLANTS WITH DAMAGED, CRACKED OR LOOSE ROOTBALLS WILL BE REJECTED. BARE ROOT PLANTINGS OF WOODY MATERIAL IS ALLOWED ONLY WITH PERMISSION FROM THE LANDSCAPE DESIGNER.

I. SIZES. PLANT SIZES SHALL BE AT LEAST THE SIZE INDICATED IN THE PLANT SCHEDULE. LARGER STOCK IS ACCEPTABLE PROVIDED THAT IT HAS NOT BEEN CUT BACK TO SIZE SPECIFIED, AND THAT THE ROOT BALL IS PROPORTIONATE TO THE SIZE OF THE PLANT. MEASUREMENTS, CALIPER, BRANCHING AND BALLING AND BURLAPPING SHALL CONFORM TO THE AMERICAN STANDARD OF NURSERY STOCK BY THE AMERICAN ASSOCIATION OF NURSERYMEN (LATEST EDITION).

J. FORM: EVERGREEN TREES, IF USED, SHALL HAVE SINGLE TRUNKS AND SYMMETRICAL, WELL-DEVELOPED FORM. DECIDUOUS TREES SHALL BE SINGLE TRUNKED UNLESS SPECIFIED AS MULTI-STEM IN THE PLANT SCHEDULE. SHRUBS SHALL HAVE MULTIPLE STEMS, AND BE WELL-BRANCHED. K. PLANTING: PLANTING SHALL BE DONE IN ACCORDANCE WITH ILLUSTRATED DETAILS IN THE MITIGATION PLAN SET AND ACCEPTED INDUSTRY STANDARDS.

WEEDING: EXISTING AND EXOTIC VEGETATION IN THE MITIGATION AND BUFFER AREAS WILL BE HAND WEEDED FROM AROUND ALL NEWLY INSTALLED PLANTS AT THE TIME OF INSTALLATION. NO CHEMICAL CONTROL OF VEGETATION ON ANY PORTION OF THE SITE IS ALLOWED WITHOUT THE WRITTEN PERMISSION OF THE CITY.

M. COMPOST: ALL LANDSCAPED AREAS DENUDED OF VEGETATION AND ALL PLANTING PIT AREAS SHALL RECEIVE NO LESS THAN 2" OF COMPOST AFTER PLANTING. COMPOST SHALL BE KEPT WELL AWAY (AT LEAST 2") FROM THE TRUNKS AND STEMS OF WOODY PLANTS. COMPOST SHALL BE CEDAR GROVE PURE COMPOST OR APPROVED EQUAL. NO BARK PRODUCTS OR SAWDÚST WILL BE PERMITTED. WEED-FREE STRAW MAY BE REQUIRED FOR APPLICATION OVER COMPOST FOR EROSION CONTROL (SEE EROSION CONTROL NOTES).

N. SITE CONDITIONS: CONTRACTOR SHALL IMMEDIATELY NOTIFY THE LANDSCAPE DESIGNER AND WETLAND BIOLOGIST OF DRAINAGE OR SOIL CONDITIONS LIKELY TO BE DETRIMENTAL TO THE GROWTH OR SURVIVAL OF PLANTS. PLANTING OPERATIONS SHALL NOT BE CONDUCTED UNDER THE FOLLOWING CONDITIONS: FREEZING WEATHER, WHEN THE GROUND IS FROZEN, EXCESSIVELY WET WEATHER, EXCESSIVELY WINDY WEATHER, OR IN EXCESSIVE HEAT. O. PLANT LOCATIONS: LOCATIONS SHALL BE AS DEPICTED IN THE APPROVED PLAN SET. THE LANDSCAPE DESIGNER AND / OR WETLAND BIOLOGIST MAY

P. PLANTING IN PITS: PLANTING PITS SHALL BE CIRCULAR OR SQUARE WITH VERTICAL SIDES, AND SHALL BE 6" DEEPER AND 12" LARGER IN DIAMETER THAN THE ROOT BALL OF THE PLANT. BREAK UP THE SIDES OF THE PIT IN COMPACTED SOILS. SET PLANTS UPRIGHT IN PITS, WITH CROWN OF ROOT BALL 2"-3" ABOVE FINAL GRADE. BURLAP SHALL BE REMOVED FROM THE PLANTING PIT. BACKFILL SHALL BE TAMPED DOWN FIRMLY.

CHANGE THE LOCATIONS OF PLANTINGS SHOWN ON PLANS BASED ON FIELD CONDITIONS.

APPROVED PRIOR TO PLANTING.

18. HAND SEEDING: SEEDING IS REQUIRED AS DESCRIBED IN APPROVED PLANS, A. TIMING: SEEDING SHALL NOT TAKE PLACE UNTIL MULCHING IS COMPLETE. CONTRACTOR SHALL INSURE THAT AREAS TO RECEIVE SEED ARE CLEAN OF DEBRIS AND THAT FINAL GRADES ARE CORRECT. SEEDING SHALL BE PERFORMED AFTER OTHER PLANT INSTALLATION IS COMPLETE. SEEDING IS THE FINAL STEP OF THE INITIAL INSTALLATION; SITE SHALL BE CLOSED TO ALL VEHICLES AND FOOT TRAFFIC SHALL BE MINIMIZED AFTER SEEDING IS COMPLETE. SEEDING SHALL NOT TAKE PLACE WHEN THE GROUND IS FROZEN OR IN WINDY WEATHER. SEEDIS SHALL BE HAND BROADCAST OR BY MECHANICAL HAND POWERED SPREADER, WITH AS EVEN DISTRIBUTION AS FEASIBLE. AREAS WITHIN 6"-12" OF STEMS OF INSTALLED PLANTS SHALL NOT BE SEEDED.

19. MAINTENANCE: MAINTENANCE SHALL BE REQUIRED IN ACCORDANCE WITH CITY SENSITIVE AREAS MITIGATION GUIDELINES (2000) AND APPROVED PLANS.

DESIGNER AND / OR WETLAND BIOLOGIST

D. STANDARDS FOR REPLACEMENT PLANTS: REPLACEMENT PLANTS SHALL MEET THE SAME STANDARDS FOR SIZE AND TYPE AS THOSE SPECIFIED FOR ORIGINAL INSTALLATION UNLESS OTHERWISE DIRECTED BY THE LANDSCAPE DESIGNER, WETLAND BIOLOGIST, AND/OR CITY ECOLOGIST. REPLACEMENT PLANTS SHALL BE INSPECTED AS DESCRIBED ABOVE FOR THE ORIGINAL INSTALLATION. E. REPLANTING: PLANTS THAT HAVE SETTLED IN THEIR PLANTING PITS TOO DEEP, TOO SHALLOW, LOOSE, OR CROOKED SHALL BE REPLANTED

A. VEGETATION MONITORING: SAMPLING POINTS OR TRANSECTS WILL BE ESTABLISHED FOR VEGETATION MONITORING, AND PHOTO-POINTS ESTABLISHED FROM WHICH PHOTOS WILL BE TAKEN THROUGHOUT THE MONITORING PERIOD. LINEAR TRANSECTS ARE THE PREFERRED METHOD FOR VEGETATION MONITORING FOR THIS SITE. NO LESS THAN ONE (1) - 25 METER TRANSECTS WILL BE ESTABLISHED IN THE RESTORATION AREA. PERMANENT TRANSECT LOCATION(S) MUST BE IDENTIFIED ON RESTORATION SITE PLANS IN THE FIRST MONITORING REPORT (THEY MAY BE DRAWN ON APPROVED RESTORATION PLANS BY HAND). EACH TRANSECT SHALL DETAIL HERB, SHRUB, AND TREE AERIAL COVER AT RADII OF 1M, 5M, AND 10M RESPECTIVELY, USING THE BRAUN-BLANQUET RELEVE METHOD OR OTHER ACCEPTABLE FIELD METHOD. B. PHOTOPOINTS: NO LESS THAN THREE (3) PHOTOPOINTS WILL BE ESTABLISHED - PHOTOGRAPHS WILL BE TAKEN FROM AT LEAST THREE (3) POINTS WITHIN THE RESTORATION AREA TO VISUALLY DEPICT THE CONDITION OF THE RESTORATION AREA. C. REPORTS: MONITORING REPORTS SHALL BE SUBMITTED AFTER THE END OF EACH GROWING SEASON (BY NOVEMBER 15) FOR FIVE (5)

VI. SOILS. INCLUDING TEXTURE. VII. RECEIPTS FOR OFF-SITE DISPOSAL OF ANY

D. CONTINGENCY PLAN: SHOULD ANY MONITORING REPORT REVEAL THE MITIGATION HAS FAILED IN WHOLE OR IN PART, AND SHOULD THAT FAILURE BE BEYOND THE SCOPE OF ROUTINE MAINTENANCE, A CONTINGENCY PLAN WILL BE SUBMITTED. THE CONTINGENCY PLAN MAY RANGE MONITORING PERIOD FOR THAT MITIGATION.

PREPARATION AND PLANTING NOTES: 1. ENSURE THAT ALL NON-NATIVE VEGETATION SUCH AS HIMALAYAN BLACKBERRY HAS BEEN REMOVED IN THE MITIGATION AREAS.

2. DECONSOLIDATE DISTURBED SOIL TO A MINIMUM DEPTH OF 12". SPREAD 2" (TWO INCHES) OF VEGETATIVE COMPOST OVER BARE SOILS WITHIN MITIGATION AREA. 3. MIX INTO SOIL TO A DEPTH OF 12" (TWELVE INCHES) USING A ROTOTILLER OR A SHOVEL.

4. PUT PLANTS IN THEIR PLACES ACCORDING TO THE APPROVED BASIC MITIGATION PLAN.

5. DIG SQUARE BOTTOMED HOLES FOR PLANTS, TWICE THE SIZE OF CONTAINER (SEE SHRUB PLANTING DETAIL). 6. SCORE EDGES OF PLANTING HOLE WITH SHOVEL, SO THAT ROOTS CAN TRAVEL OUTSIDE HOLE.

7. LOOSEN PLANT ROOTS SLIGHTLY, AND PLACE IN CENTER OF HOLE, UPRIGHT AND LEVEL WITH GROUND SURFACE.

8. AFTER ALL PLANTS HAVE BEEN PLANTED, HANDSEED OVER THE ENTIRE RESTORATION AREA. USE APPROXIMATELY 1-2 POUNDS OF GRASS SEED

MIX PER 1,000 SQ. FT. OF MITIGATION AREA USING THE SEED MIXES NOTED BELOW. 9. WATER THE MITIGATION PLANTS WITH WATER RIGHT AFTER PLANTING. CONTINUE TO WATER AS NECESSARY TO ENSURE PLANT SURVIVAL. 10. PLAN SHOWS PLANTS ARRANGED IN NATURALIZED CLUSTERS. PLAN SHOWS CERTAIN PLANTS IN THE WETTER BUFFER AND DRIER BUFFER,

MILLS SINGLE FAMILY RESIDENTIAL (SFR)

Q. WATER: PLANTS SHALL BE WATERED MIDWAY THROUGH BACKFILLING, AND AGAIN UPON COMPLETION OF BACKFILLING. A RIM OF EARTH SHALL BE MOUNDED AROUND THE BASE OF THE TREE OR SHRUB NO CLOSER THAN THE DRIP LINE, EXCEPT ON STEEP SLOPES OR IN HOLLOWS. PLANTS SHALL BE WATERED A SECOND TIME WITHIN 24-48 HOURS AFTER INSTALLATION. R. INTERMEDIATE INSPECTIONS: ALL PLANTS SHALL BE INSPECTED AND APPROVED BY THE LANDSCAPE DESIGNER AND /OR WETLAND BIOLOGIST PRIOR TO INSTALLATION. CONDITION OF ROOTS OF A RANDOM SAMPLE OF PLANTS WILL BE INSPECTED, AS WELL AS ALL ABOVEGROUND GROWTH ON ALL PLANTS. ROOTS OF ANY BARE ROOT PLANTS, IF PERMITTED FOR USE, WILL BE INSPECTED. PLANT

MATERIAL MAY BE APPROVED AT THE SOURCE, AT THE DISCRETION OF THE LANDSCAPE DESIGNER AND THE WETLAND BIOLOGIST, BUT ALL MATERIAL MUST BE RE-INSPECTED AND APPROVED ON THE SITE PRIOR TO INSTALLATION. PLANT LOCATIONS SHALL BE INSPECTED AND

B. SEED MIX: USE WETLAND SEED MIX IN WETLAND AREA AND BUFFER SEED MIX FOR WETLAND BUFFER AREAS. THE MIX SHOULD BE MATTER DETRIMENTAL TO PLANT GROWTH. NOTE: SEED MIX SHOULD BE ORDERED AS EARLY AS POSSIBLE TO INSURE AN ADEQUATE SUPPLY OF SPECIFIED NATIVE SEED. SEED MIX SHALL NOT INCLUDE CLOVER, PERENNIAL GRASS OR TURF GRASS. C. POST SEEDING EROSION CONTROL: SCATTER 2" OF CERTIFIED WEED-FREE STRAW ON ALL BARE GROUND AFTER SEEDING IS COMPLETE AND INSPECTED, FOR EROSION CONTROL (SEE EROSION CONTROL NOTES).

A. SURVIVAL: THE APPLICANT SHALL BE RESPONSIBLE FOR THE HEALTH OF 100% OF ALL NEWLY INSTALLED PLANTS FOR ONE GROWING SEASON AFTER INSTALLATION HAS BEEN ACCEPTED BY CITY ECOLOGIST (SEE PERFORMANCE STANDARDS). A GROWING SEASON IS DEFINED AS OCCURRING FROM SPRING (MARCH 15 - MARCH 15, FOLLOWING YEAR). FOR FALL INSTALLATION, THE GROWING SEASON WILL BEGIN THE FOLLOWING SPRING. THE APPLICANT SHALL REPLACE ANY PLANTS THAT ARE FAILING, WEAK, DEFECTIVE IN MANNER OF GROWTH, OR DEAD DURING THIS GROWING SEASON, AS DIRECTED BY THE APPLICANT'S LANDSCAPE DESIGNER, WETLAND BIOLOGIST, AND/OR CITY ECOLOGIST

B. INSTALLATION TIMING FOR REPLACEMENT PLANTS: THE APPLICANT'S LANDSCAPE DESIGNER, WETLAND BIOLOGIST, AND/OR CITY ECOLOGIST SHALL DETERMINE TIMING OF THE INSTALLATION FOR REPLACEMENT PLANTS. C. DURATION AND EXTENT: IN ORDER TO ACHIEVE PERFORMANCE STANDARDS, THE APPLICANT SHALL HAVE THE MITIGATION AREA MAINTAINED

FOR THE DURATION OF THE MONITORING PERIOD, 5 YEARS. MAINTENANCE WILL INCLUDE WATERING, WEEDING AROUND BASE OF INSTALLED PLANTS PRUNING FERTILIZING REPLACEMENT REMOVAL OF DEAD MATERIAL (OTHER THAN FALLEN LOGS LARGE WOODY DEBRIS FTC) RESTAKING, AND ANY OTHER MEASURES NEEDED TO INSURE PLANT SURVIVAL. ALL MAINTENANCE SHALL BE DIRECTED BY THE LANDSCAPE

AS DIRECTED BY THE LANDSCAPE DESIGNER, WETLAND BIOLOGIST, AND/OR CITY ECOLOGIST. 20. MONITORING: MONITORING SHALL BE CONDUCTED IN ACCORDANCE WITH THE APPROVED MITIGATION / RESTORATION MONITORING PLAN.

CONSECUTIVE YEARS FOLLOWING SUCCESSFUL INSTALLATION INSPECTION. MONITORING REPORTS MUST INCLUDE DESCRIPTION / DATA FOR: I. PLANT SURVIVAL, VIGOR, AND AERIAL COVERAGE FROM EVERY PLANT COMMUNITY (TRANSECT DATA) II. SITE HYDROLOGY, INCLUDING EXTENT OF INUNDATION, SATURATION, DEPTH TO GROUNDWATER, FUNCTION OF

NY HYDROLOGIC STRUCTURES, INPUTS, OUTLETS, ETG III. SLOPE CONDITION. SITE STABILITY, ANY STRUCTURES OR SPECIAL FEATURES

IV. BUFFER CONDITIONS, E.G. SURROUNDING LAND USE, USE BY HUMANS, WILD AND DOMESTIC CREATURES OBSERVED WILDLIFE, INCLUDING AMPHIBIANS, AVIANS, AND OTHERS

MUNSELL COLOR, ROOTING AND OXIDIZED RHIZOSPHERES

DUMPING, WEEDS, OR INVASIVE PLANTS VIII. RECEIPTS FOR ANY STRUCTURAL REPAIR OR REPLACEMENT

IX. 4" X 6" COLOR PHOTOGRAPHS TAKEN FROM PERMANENT PHOTO-POINTS AS SHOWN ON MONITORING PLAN.

ACCORDING TO THEIR WATER AND LIGHT NEEDS.





PRE-PRINTED PLASTIC SIGN

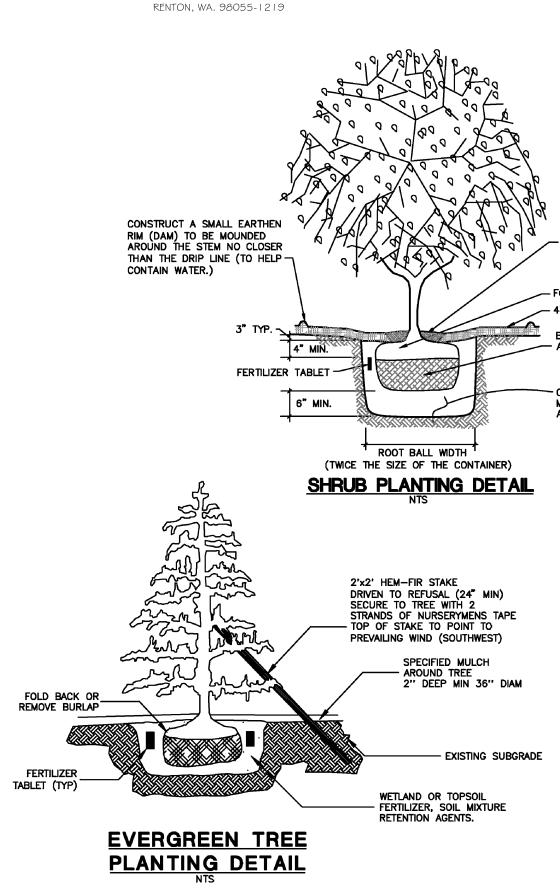
5' TO GRADE

PREASURE-TREATED POST SET 3' INTO HOLE

KING COUNTY WETLAND/STREAM SIGN INSTALLATION DETAIL . WETLAND/STREAM SIGN SHALL BE POSTED AT THE BOUNDARY BETWEEN THE SENSITIVE AREA BUFFER, SETBACK AREA OR TRACT AND THE BUILDING

SETBACK AREA. 2. ONE SIGN SHALL BE POSTED WHERE SHOWN ON THE PLAN. SIGNS MAY ALSO BE ATTACHED TO FENCES.

3. SIGNS ARE AVAILABLE FOR \$2.50 FROM: KING COUNTY BUILDING AND LAND DEVELOPMENT DIVISION 900 OAKSDALE AVENUE SW



MITIGATION NOTES AND DETAILS



11

POSTS ARE PRECUT

-FOR FENCE RAIL

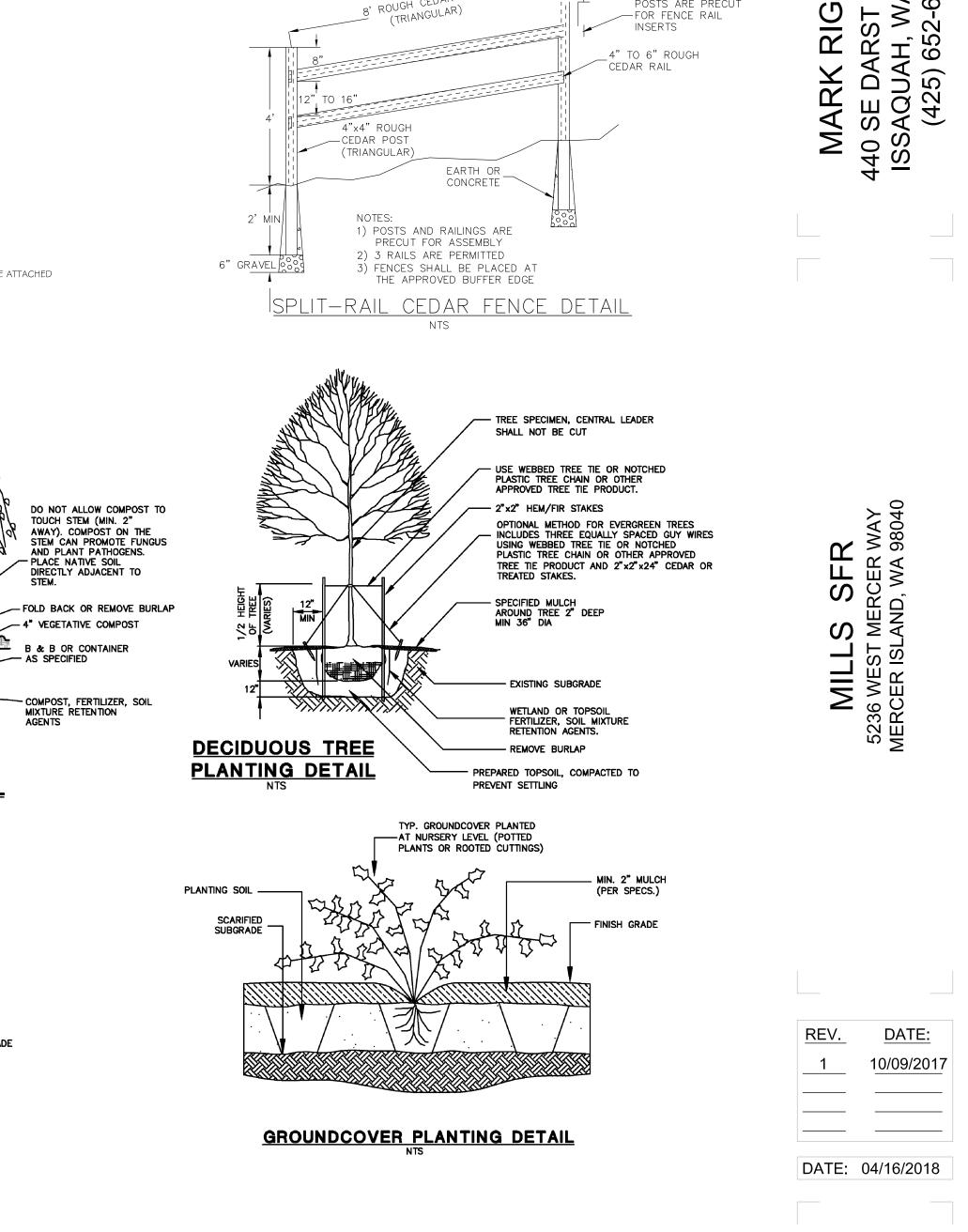
INSERTS

 \mathbf{O}

Ω

δ

 \bigcirc



ROUGH CEDAR TYPE

TRIANGULAR)